Flood Mapping in the Cedar River Basin

Aimed at identifying priority areas within the Cedar River Watershed where Wildlife priority habitats, floodplains and wetlands overlap.

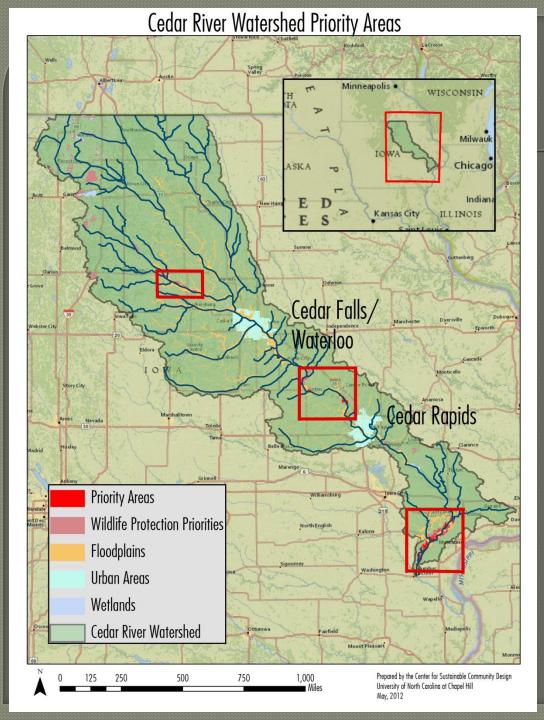
Data Collected from Iowa's Department of Natural Resources Geographic Information Systems Library.

Data Used

- Cedar River
 Watershed
- Iowa Floodplains
- Wildlife Protection Priority Areas
- Designated Wetlands
 Setback



Photo Courtesy of Blue Planet, Green Living



Cedar River Watershed Priority Area Map

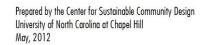
Analyzes the intersection of-

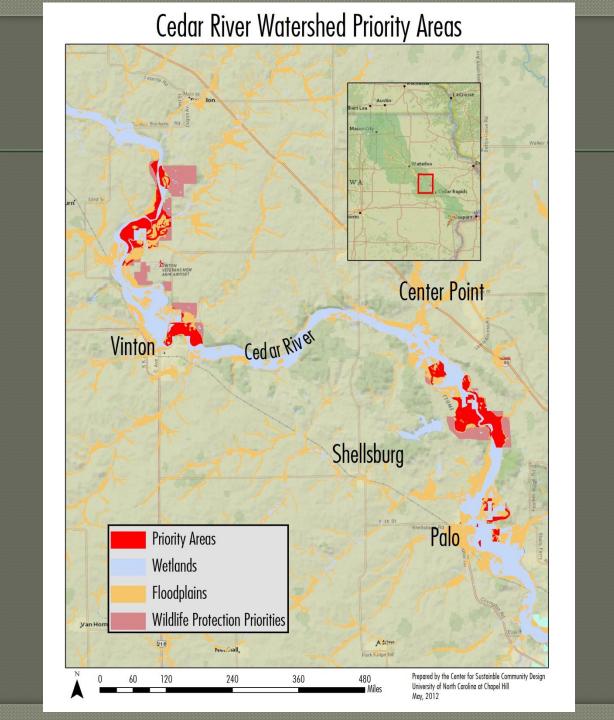
- Wildlife Protection
 Priorities
- Iowa Floodplains
- Iowa Wetlands

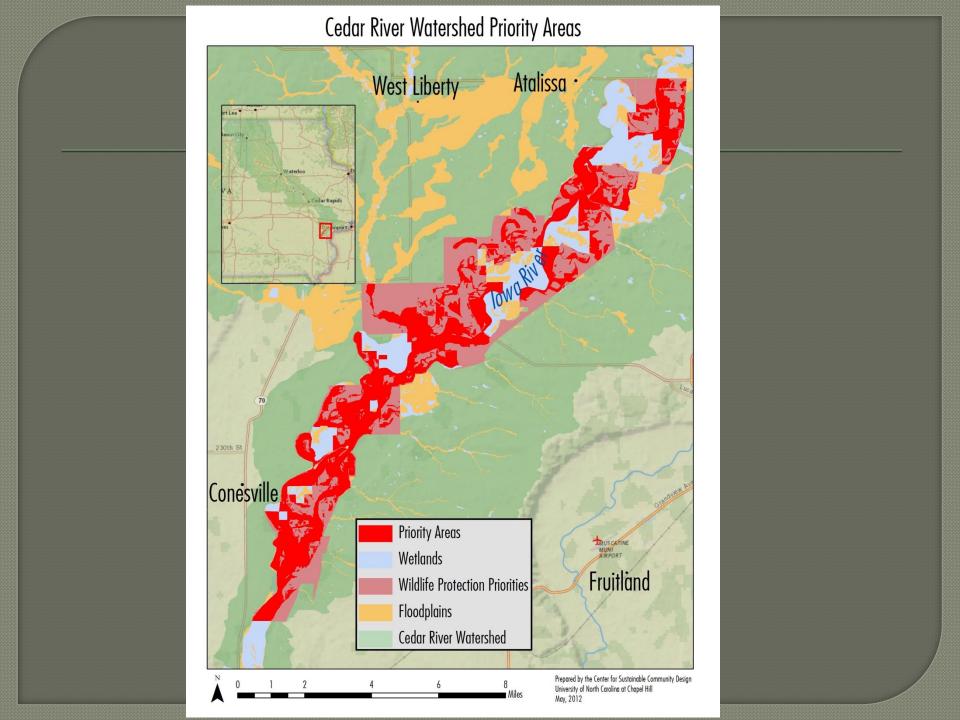
Three areas of concentrated intersecting data layers

- Northwest of Cedar Falls
- 2. Northwest of Cedar Rapids
- 3. Southeastern portion of the Cedar River Watershed

Cedar River Watershed Priority Areas Allison Dumont Mason City 220th St Dubuque IOWA Cedar Rapids DesMoines West Fort Cedor River Kesley **Priority Areas** Wetlands Floodplains Wildlife Protection Priorities







Questions?

- © Contact Information-
 - Eric Thomas
 - enthomas@email.unc.edu